

Western Dredging Association Port of Hueneme Harbor Deepening Project Christina Birdsey & KJ May







Original Port Boundary 1937 (320 acres)

Wharf No. One Reacquisition 1947/1961

City – Port Redevelopment 1961

Wharf No. 2. Acquisition 1983

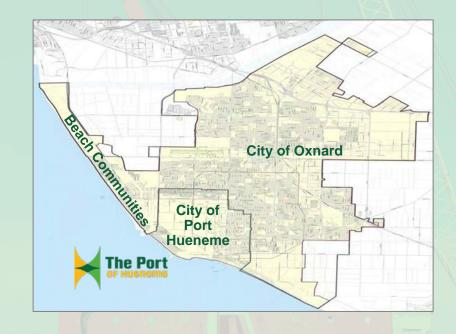
NCEL Acquisition 1994

Sunkist Site Acquisition 2000





STREAMLINED BUSINESS MODEL

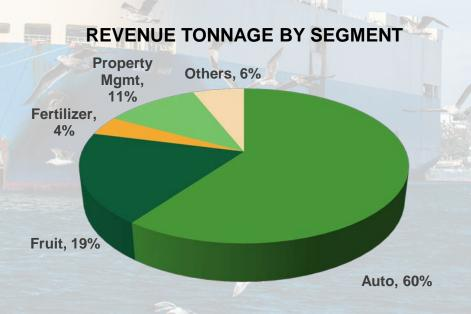


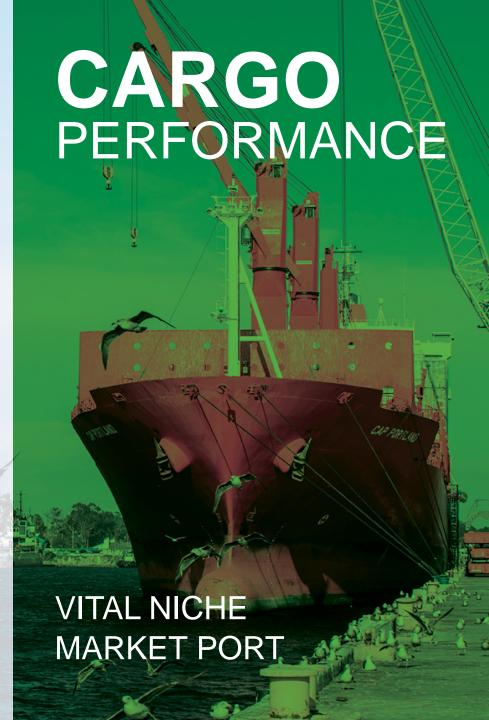




The Port is governed by five locally elected Port Commissioners.

cargo tonnage by segment other fertilizer 12% heavy eqpt 9% Bananas 42% autos bananas fruit heavy eqpt fertilizer other







ECONOMIC IMPACTS

\$1.5 Billion
Total Economic Activity

Direct Business Revenue (The Port's direct activity) \$344.3 Million

Re-Spending & -Local Consumption Total \$328.9 Million

OVERVIEW

- \$9 Billion in Cargo Value
- \$1.5 Billion Total Economic Impact
- 13,633 Total Jobs Related to Port Activity
- \$93 Million in State and Local Tax Revenues

CARGO HANDLING FACTS

- Over 3,000 Foreign & Domestic Vessel Calls
- 1,574,903 Metric Tons of Total Cargo
- 321,083 Autos; 44,358 High & Heavy Units
- 50,043 Containers

Related Business Output (Ralphs, Auto Dealers, etc.) \$848.6 Million

Related to Maritime Activity from the Port Total \$1.5 Billion

Top 11% of US Ports

For containerized and non-containerized Cargo

Why Deepen?

- Improve cargo movement efficiency
- 229,000 additional tons of cargo annually
- \$28 million in positive revenue impacts
- \$4.6 million more in taxes
- 563 new jobs



USACE Feasibility Study - 1999



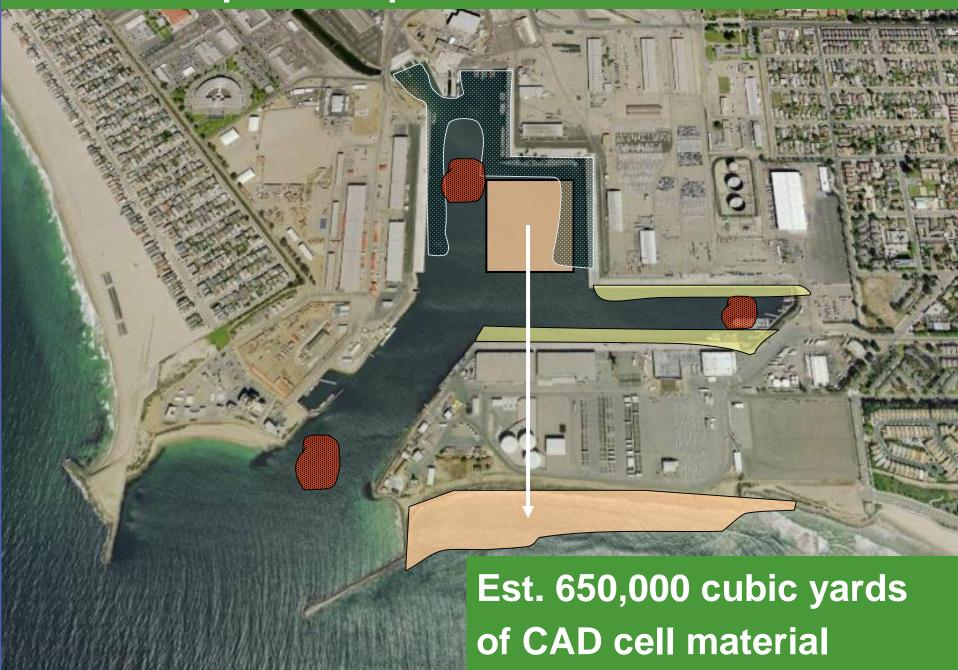
Contaminated Sediment Existed Within Harbor



Contaminated Sediment Hotspots



Confined Aquatic Disposal - 2009

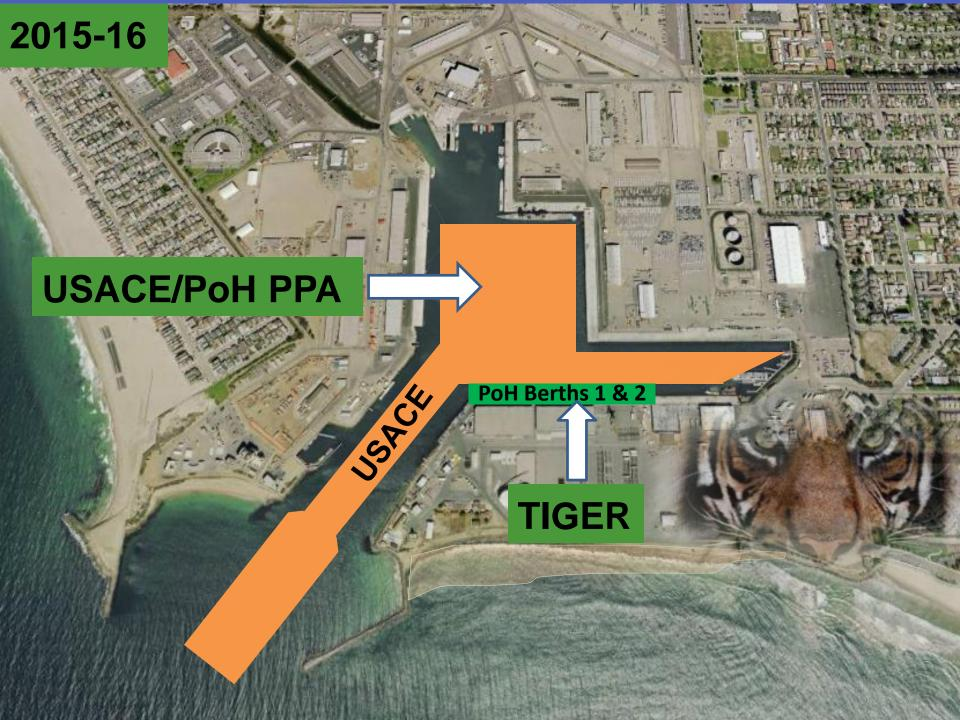


Place Contaminated Sediment into CAD - 2009

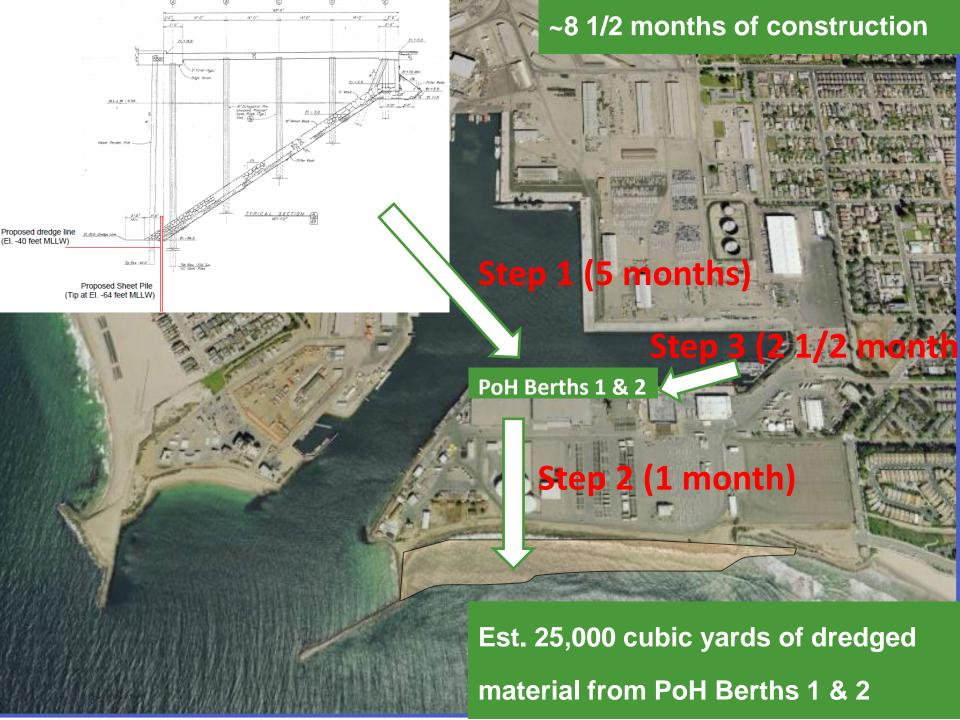


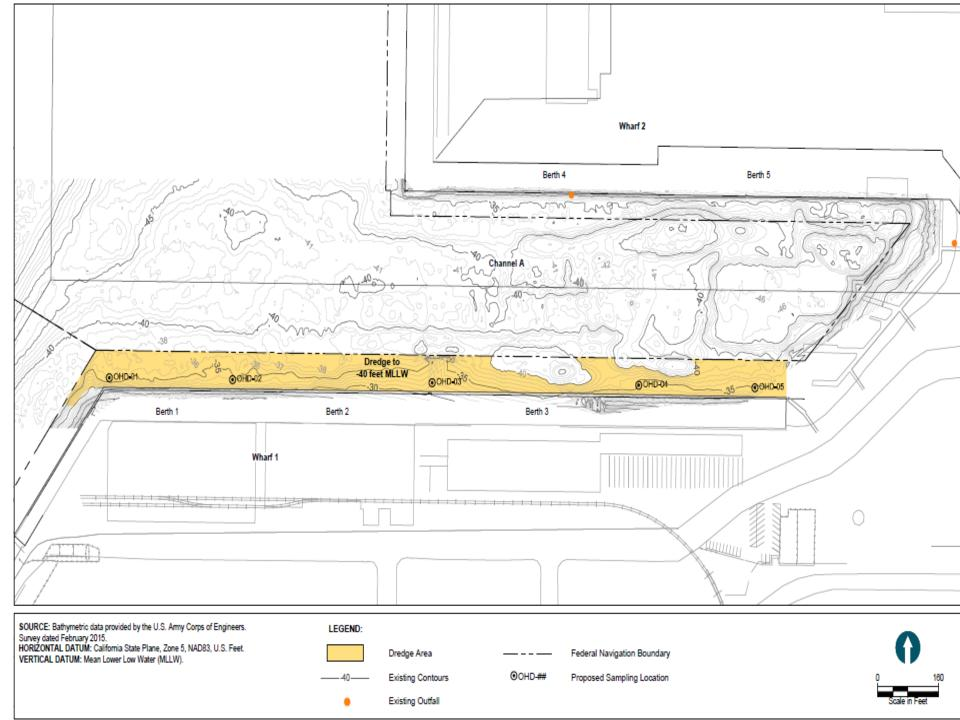


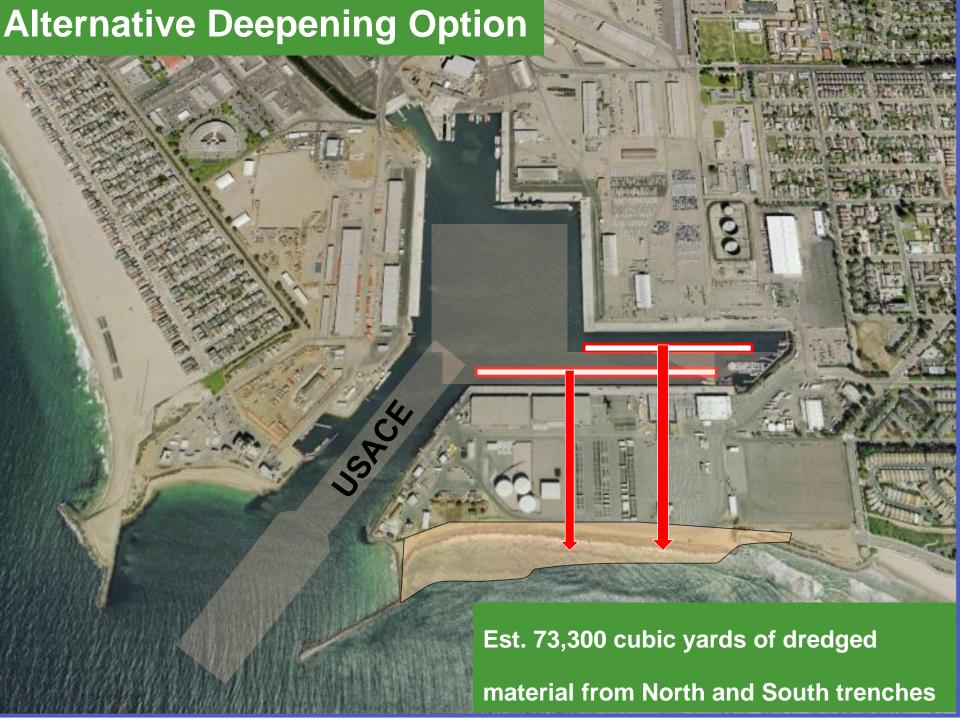
Port Hueneme CAD site - 2009

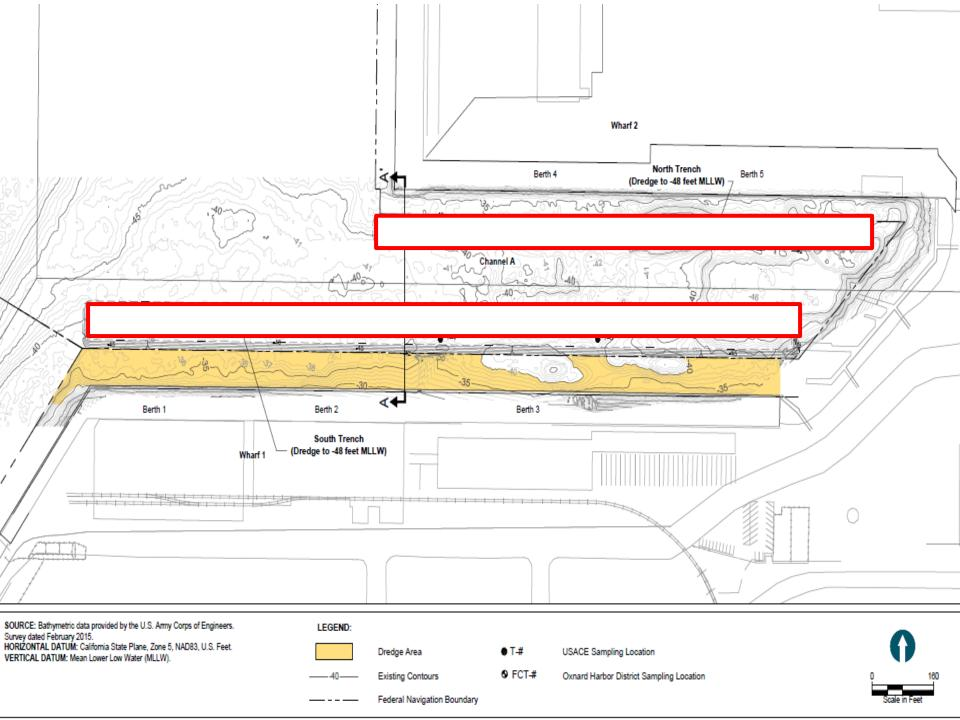


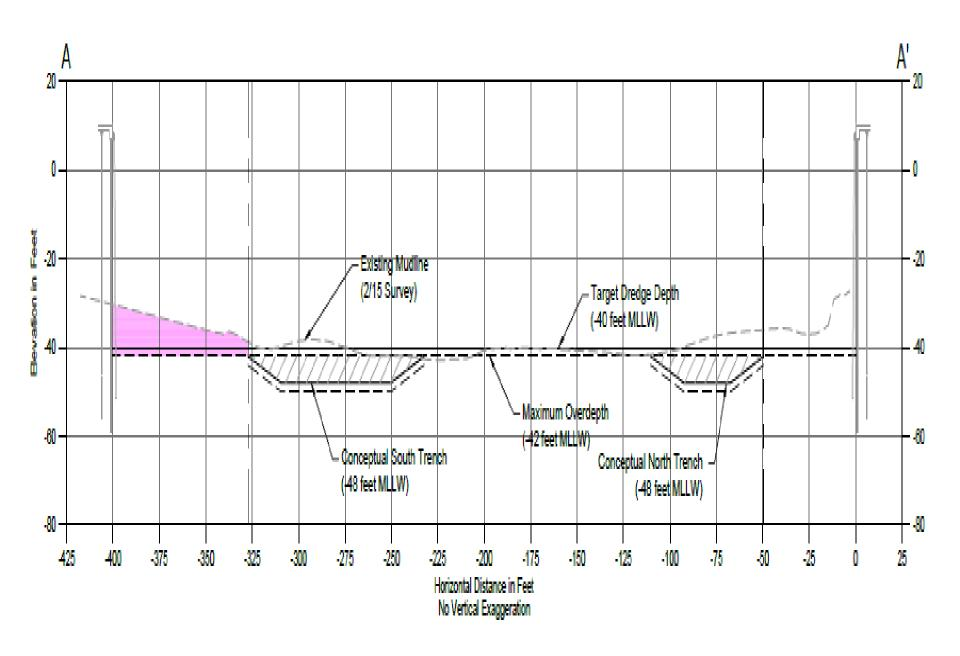


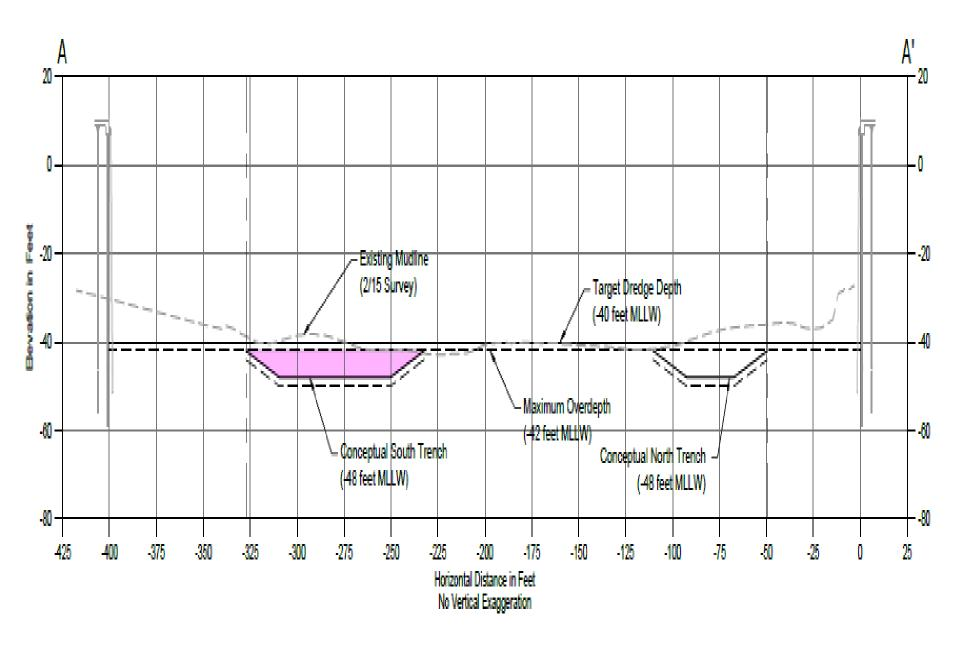


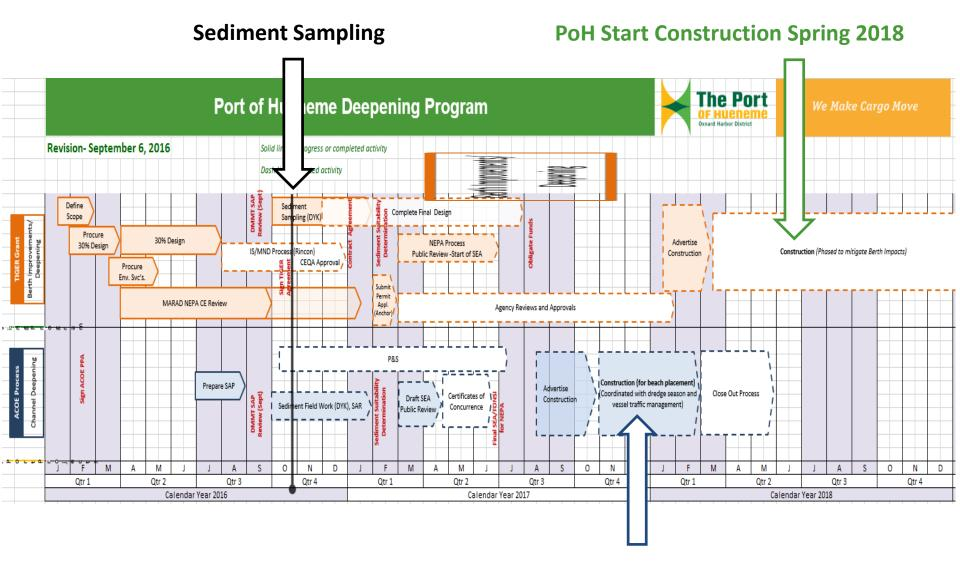












USACE Start Construction Winter 2017





www.portofhueneme.org











