# A Comprehensive Approach to Marine, Aerial, and Land Surveying

at Northwestern Michigan College





Hans W. Van Sumeren Dredging Summit & Expo '19 Waves of Change: Oceans of Opportunity June 6, 2019 Chicago, IL

Western Dredging Association

# Northwestern Michigan College

Founded in 1951 - First Community College in the State of Michigan

#2 ranked Veterans college in the country

Top 10 in nation for short term study abroad

Industry leading Commercial Pilot program

GLMA -1 of 6 federally authorized maritime academies

#### **Strategic Directions**

- Global preparation
- National/International leadership/competencies
- Networked delivery
- Lifelong relationships
- Transcribe most learning





# Drivers for today's education

#### Sector Change – Innovation and Transformation

Traditional – Who We Have Been	Future – Who We Are Becoming	
Place Based	<ul> <li>Content Based</li> </ul>	
Time Based	<ul> <li>Competency Based</li> </ul>	
Knowledge Transfer	<ul> <li>Synthesis and Application</li> </ul>	
Public Good	<ul> <li>Private Good</li> </ul>	
<ul> <li>Long Development Cycles</li> </ul>	<ul> <li>Short Development Cycles</li> </ul>	
Risk Averse	<ul> <li>Risk-taking</li> </ul>	
Reactive	Proactive	
Access	<ul> <li>Success</li> </ul>	

( Children Chil

# Networked Delivery



2009



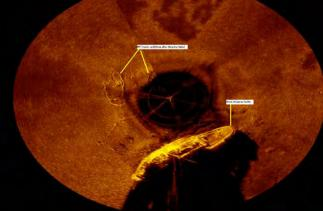






Image – Brian Abbott, Nautilus Marine Group

# **Content Focused**





#### Programming, GIS



Applied Team Training



#### Marine Platforms

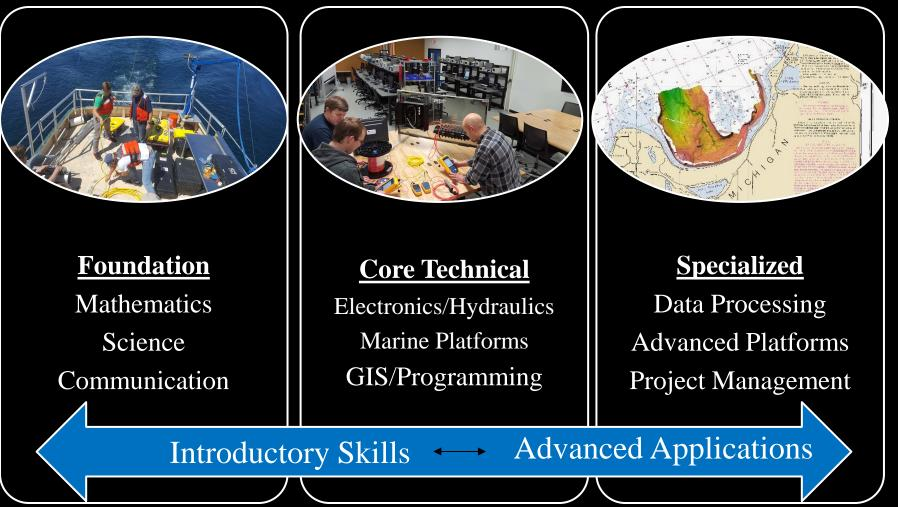


#### Electronics

#### Northwestern Michigan College; 2019 (c)

Hydraulics

### **Applied Competencies**



### Northwestern Michigan College Marine Technology Program Overview

Bachelor Degree – Marine Technology Bachelor Science Marine Technology (Currently in ABET certification process)

<u>Associate Degree – Marine Technology</u> AAS Engineering Technology – Marine

Dept. of Labor Apprentice Program US DOL Sponsored program

Marine Center 1-2 Week short format courses – topic specific

Marine Technology Camp 1 Week Camp, Co-sponsored with MTS

ROV Pilot Certificate 7 Week Training programs, ADCI credentialed





# Global Perspectives

#### Yellow River Conservancy Technical Institute, China est 2012



#### Manado State Politeknik, Bunaken Island, Indonesia est 2017





# Marine Center – short duration solutions for professional surveying and mapping markets

- ROV Operations and Technologies
- Marine Sensors and Data Acquisition
- Advanced Unmanned Aerial Technologies
- Survey Fundamentals and HD Scanning

NMC MAIN CAMPUS

Yuba Intergalactic Airfield www.uas.reaning.centree

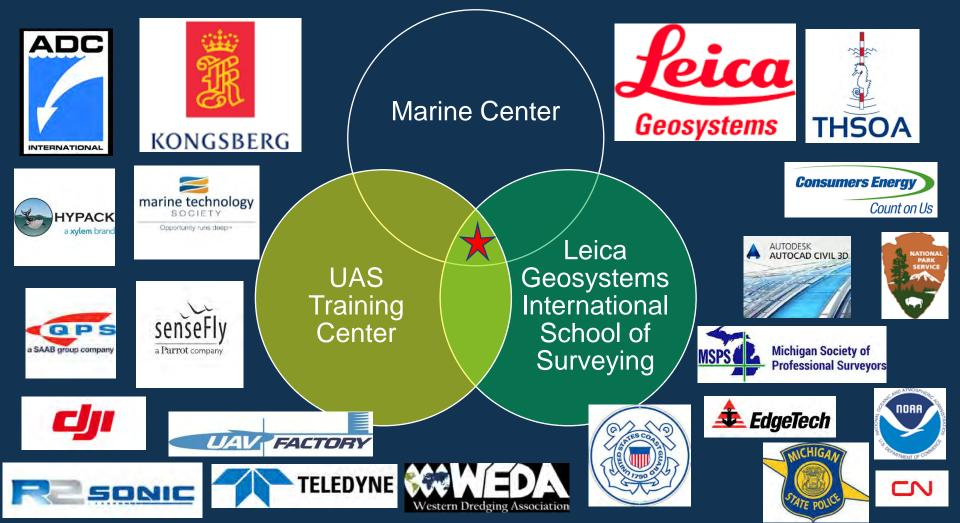
NMC AERO PARK CAMPUS

The

Marine Center Setting the Standard

NMC GREAT LAKES CAMPUS

## Leveraging Assets & Partnerships



The

Marine Center

Setting the Standard



### Comprehensive equipment support - Marine



The Marine Center Setting the Standard

Northwestern Michigan College; 2019 (c)

College

### **Comprehensive equipment support - UAS**



The Marine Center Setting the Standard

Northwestern Michigan College; 2019 (c)

College

# Surveying


#### • Built entirely for Industry and by Industry



### Comprehensive equipment support - Land surveying









Northwestern Michigan College; 2019 (c)

orthweste

Michigan

# Marine Center Training Courses



Marine	Aerial	Land Surveying
ROV Ops Certification	UAS FAA Certification	Fundamentals of Land Surveying
(ADCI Certification) Marine Technology	UAS Flight Fundamentals	Conventional Surveying Techniques
Fundamentals	Aerial Surveying & Imagery (Fundamentals)	GNSS Positioning Techniques (Operations & Datums)
Marine Acoustics	Aerial Surveying & Imagery	Surveying Data Processing, Adjustments and Imaging
Bridge Pier Inspection Marine Data Processing	(Advanced) Integrated Marine Near Shore	Route Surveying (Roads, Rails, Bridges)
SONAR for Search and	Surveys	Pipeline Surveying (Manifests, Tally, Cataloging
Recovery	Advanced UAS Platforms	Observations)
ROV for Search and Recovery	Aerial Image Data Processing	Precision Leveling & Integration of Surveying Measurements
Marine Project Management		Boundary Surveying for the New
LEAN Marine		Surveyor
Marine Archaeology Technology		Forensic Mapping for Law Enforcement
Marine Technology Camps		High Definition Scanning




### Surveying and Mapping at Northwestern Michigan College

- Partnerships and networks are key
- Competency based approaches
- Advisory boards and industry feedback are critical
- Proactive and adaptive
- Education is a business



# Thank you

Hans Van Sumeren <u>hvansumeren@nmc.edu</u> 231-995-1793



WWW.NMC.EDU

WWW.NMC.EDU/Marine-Center

WWW.NMC.EDU/Surveying

WWW.NMC.EDU/Water

WWW.NMC.EDU/Technical

Unlocking the Secrets of the World Below

