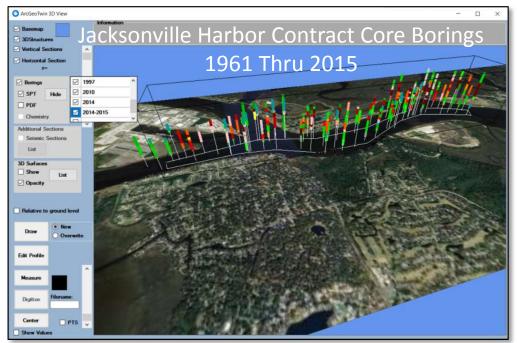
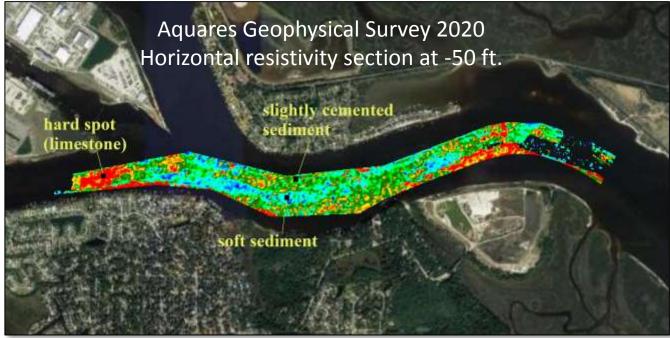


Advanced Geophysics Jacksonville Harbor Deepening



A Comparison of Core Borings Versus an Arc/Aquares Geophysical Survey St Johns River, Duval County, Jacksonville, Florida





Jacksonville Harbor Deepening

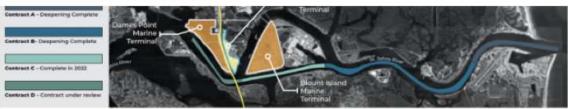






- JAXPORT currently supports more than 138,000 jobs throughout the region and creates \$31 billion in economic impact every year.
- JAXPORT has grown Asian container volumes nearly 100 percent since 2012.
- Local jobs associated with JAXPORT's Asian business grew more than 57 percent in a five-year period.
- These jobs and this business depend on harbor deepening to accommodate more cargo aboard today's bigger ships.
- More than 15,000 jobs are created or protected by this project.
- JAXPORT's leadership worked diligently to keep this project on time, reducing the scope and ensuring that the returns far outweigh the costs.
- The best environmental modeling in the world, plus peer review by scores
 of independent scientists, advocates for the environmental safety of the full
 project design.

More information about the Harbor Deepening project is available on the USACE website.



The deepening project included construction of a new turning basin adjacent to the Blount Island Marine Terminal that allows larger vessels to turn at Blount Island berths. The turning basin is slightly larger than the turning basin at the port's Dames Point Marine Terminal, which routinely turns vessels of 1,100 feet (335.3 meters) in length.

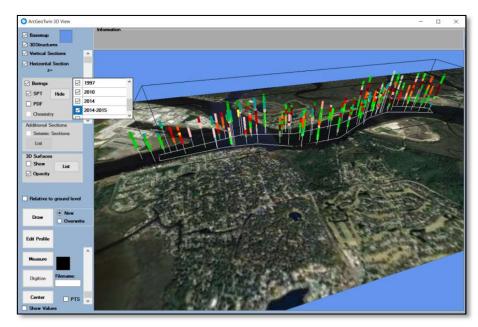
The Jacksonville deepening project is the first project of its kind in the United States to include funding from a private business. Funding sources include the federal government, the State of Florida, the City of Jacksonville, JAXPORT, and private partner SSA Atlantic.

Core Borings versus Arc/Aquares Geophysics



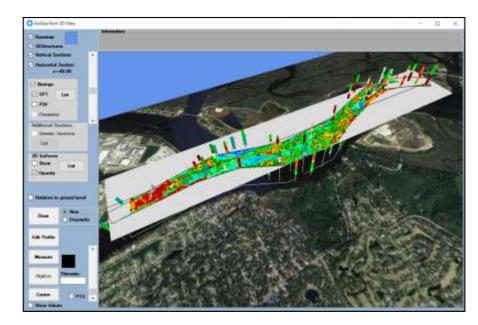
ACOE Boring Explorations

Fifty-four (54) years Exploratory boring campaigns

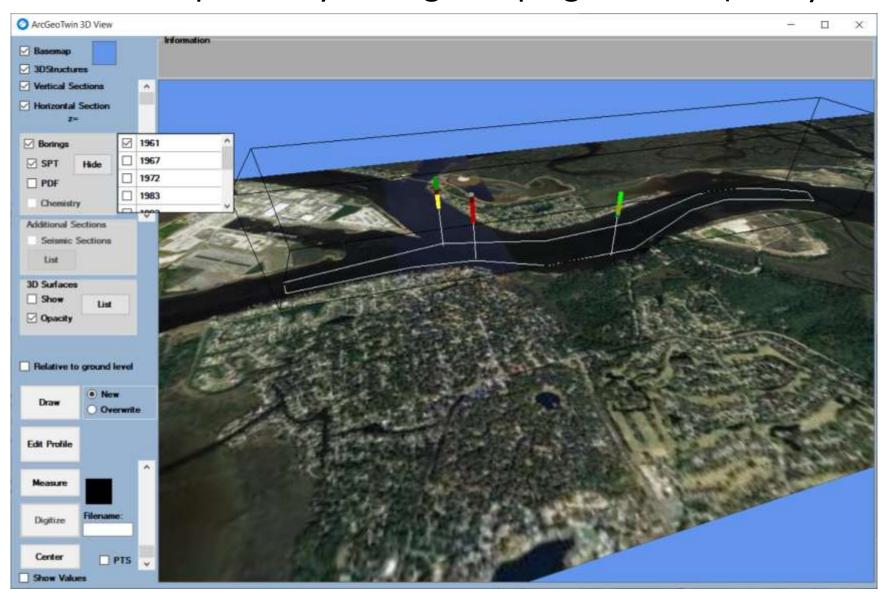


Advanced Geophysical Solution

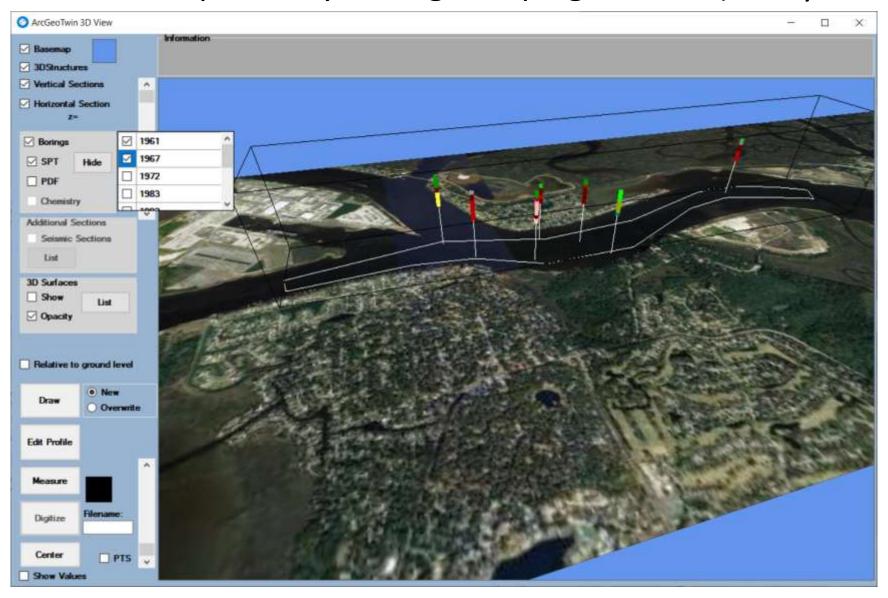
A single (1) week survey Aquares geophysical campaign



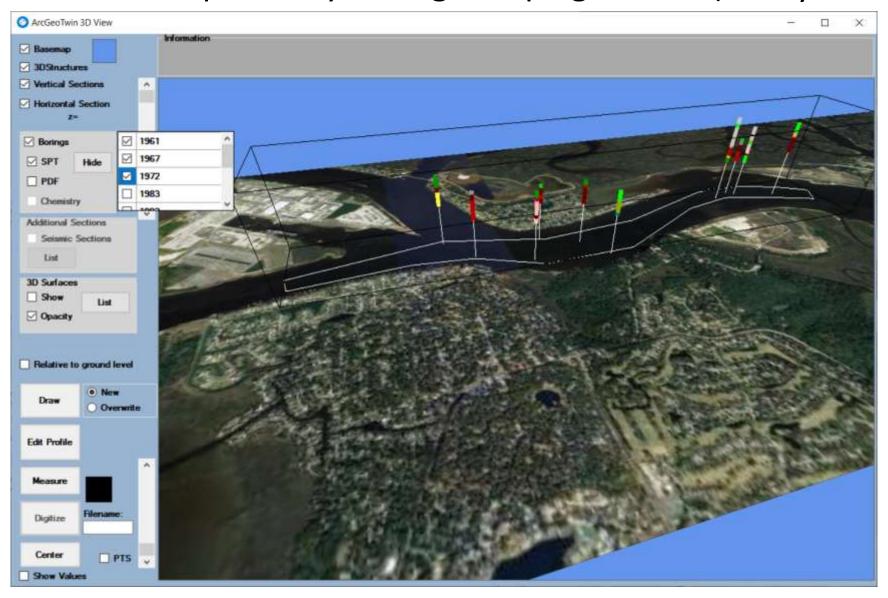
ACOE Exploratory Boring Campaign 1 of 9 (1961)



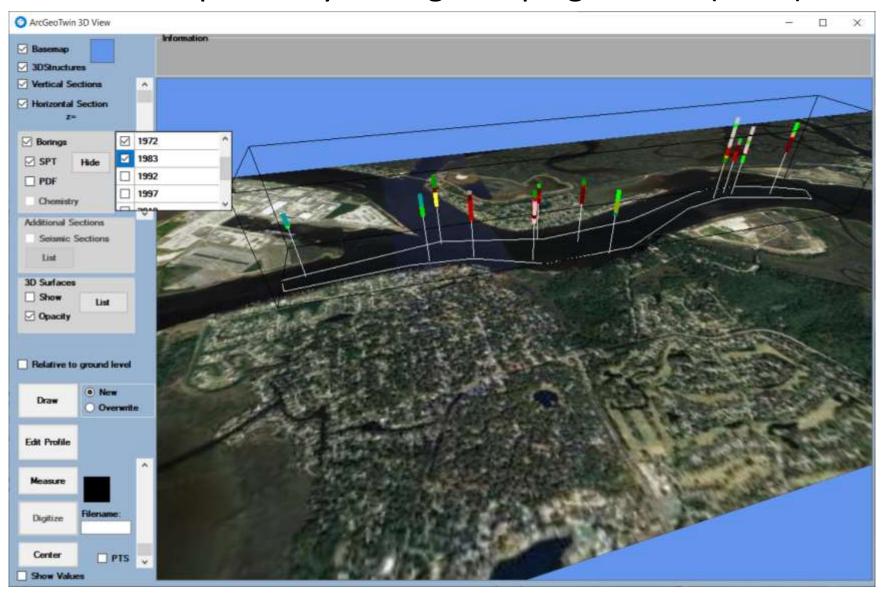
ACOE Exploratory Boring Campaign 2 of 9 (1967)



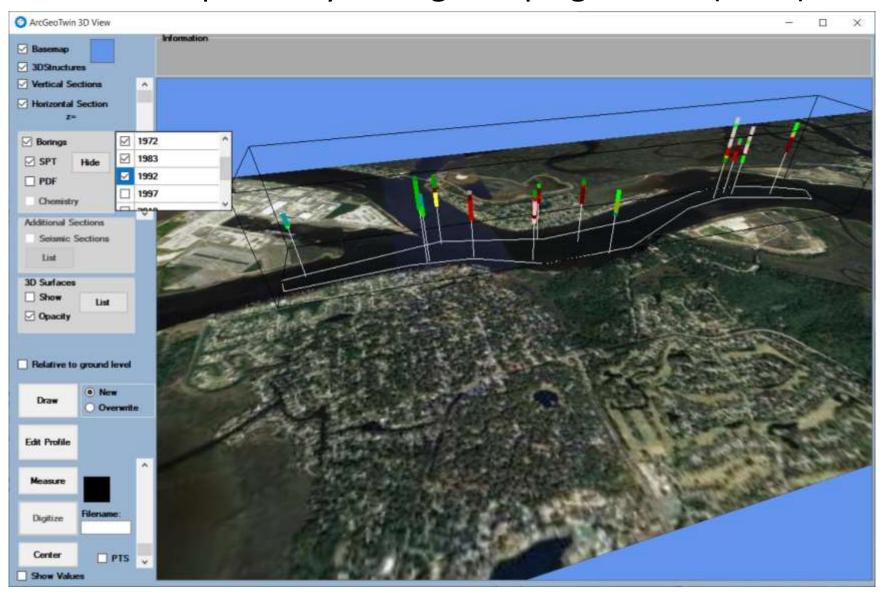
ACOE Exploratory Boring Campaign 3 of 9 (1972)



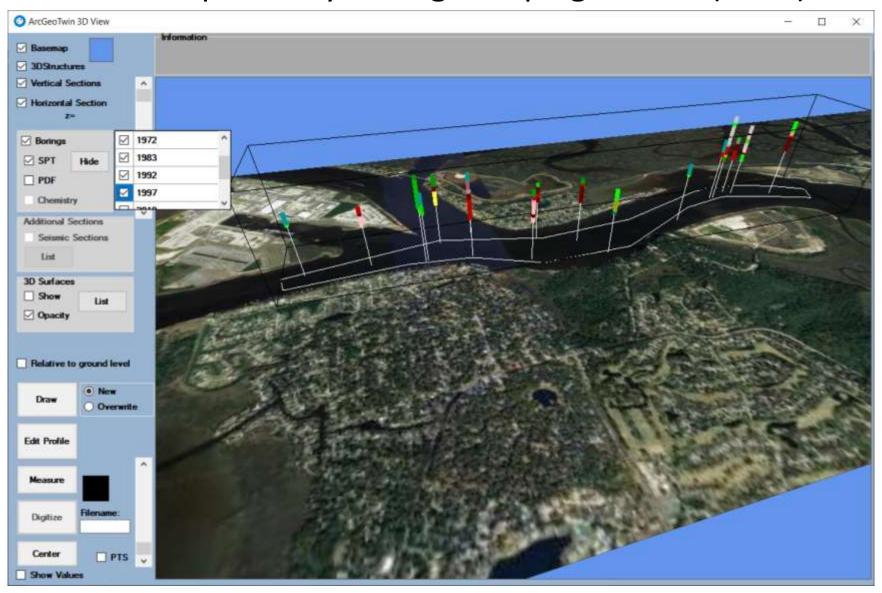
ACOE Exploratory Boring Campaign 4 of 9 (1983)



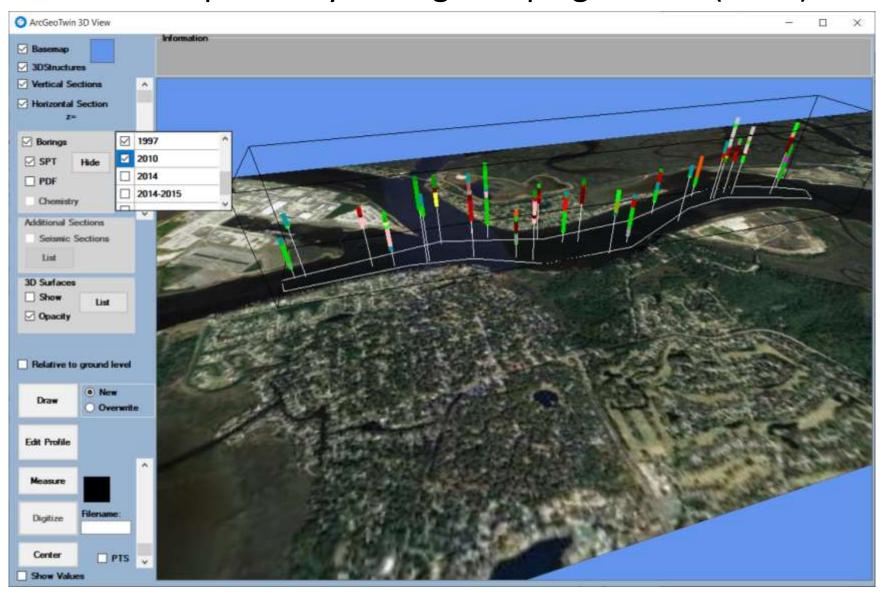
ACOE Exploratory Boring Campaign 5 of 9 (1992)



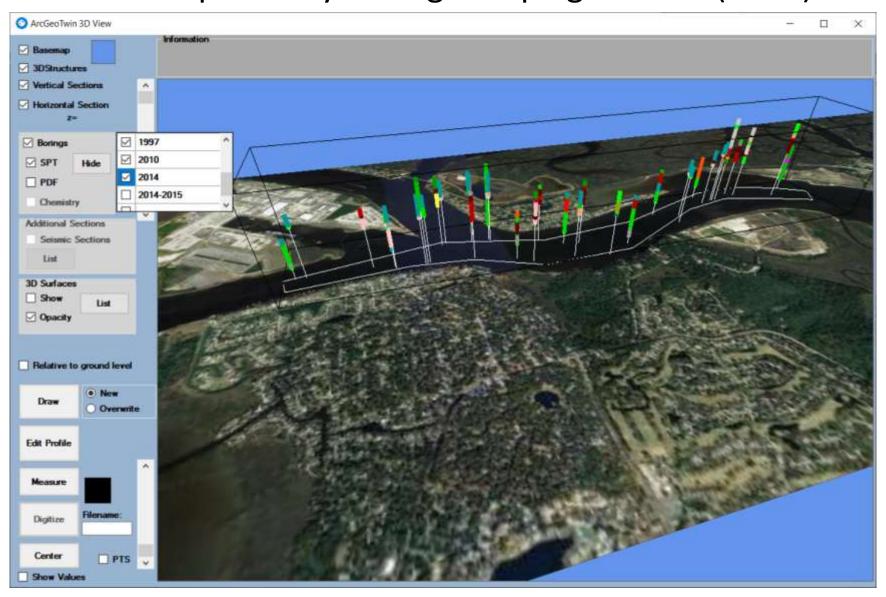
ACOE Exploratory Boring Campaign 6 of 9 (1997)



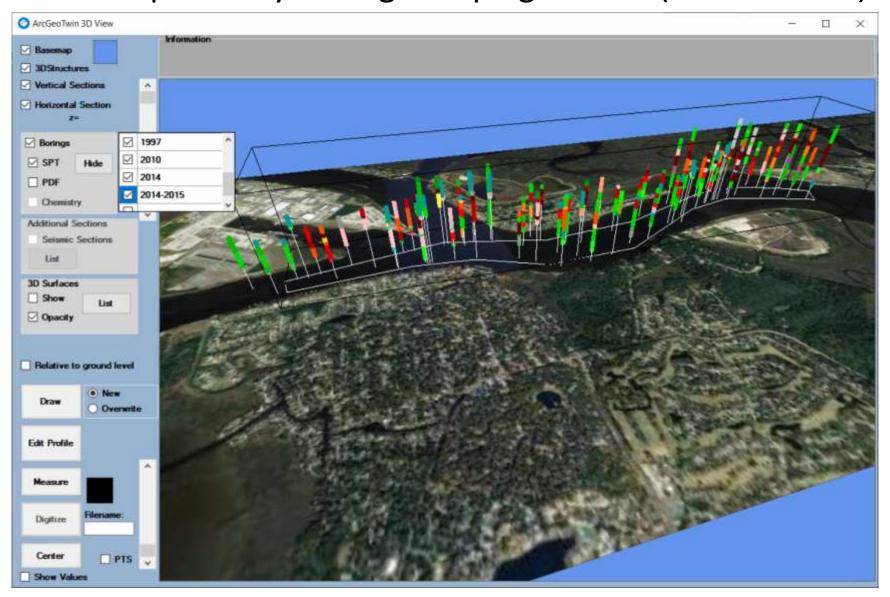
ACOE Exploratory Boring Campaign 7 of 9 (2010)



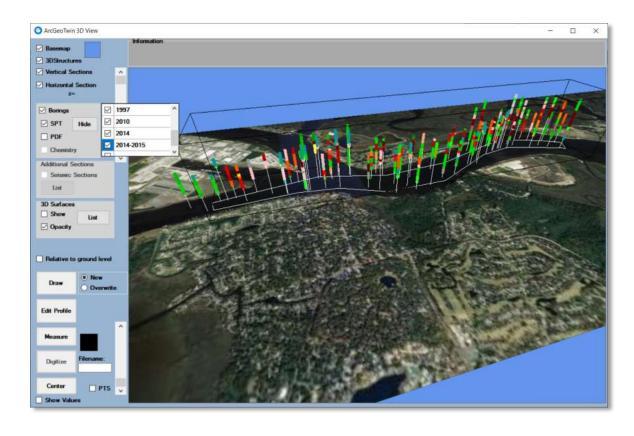
ACOE Exploratory Boring Campaign 8 of 9 (2014)



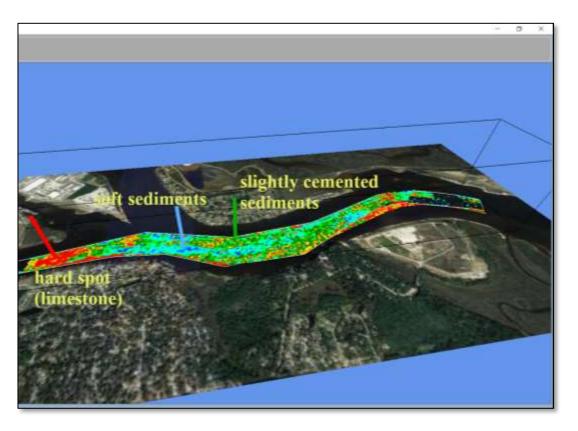
ACOE Exploratory Boring Campaign 9 of 9 (2014 – 2015)



74 Core Borings Provided in Dredging Contract Documents



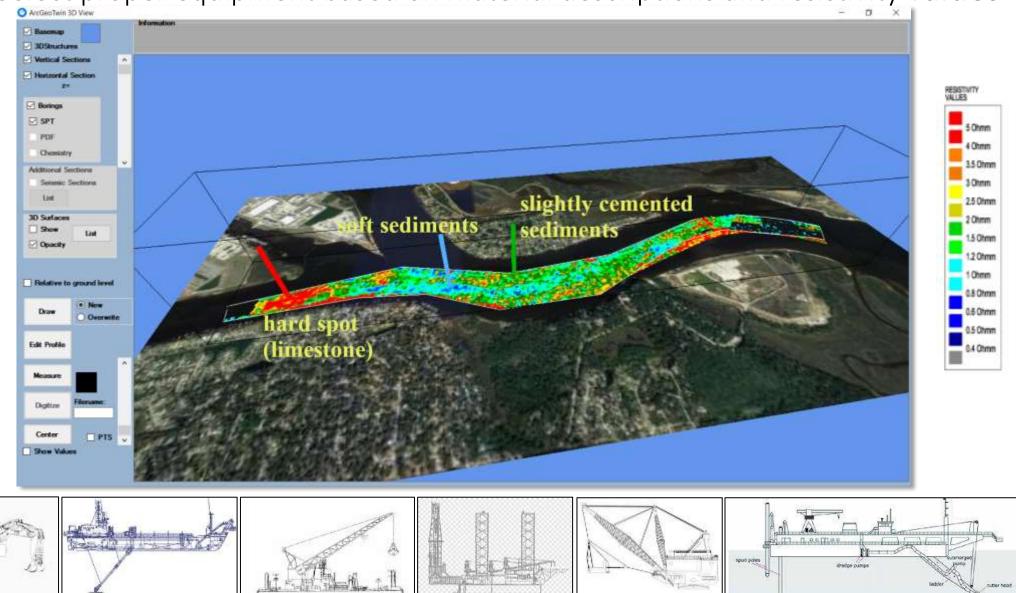
3 Core Borings Can Describe the Subsurface Utilizing an Aquares Geophysical Survey



Although the geology changes rapidly and is a mixture of rock, cemented and soft sediments, each geophysical structure, including layering can be identified and quantified in the ArcGeoTwin 4D Interactive Digital Ground Model

Planning Through Understanding the Subsurface

Select proper equipment based on material descriptions and resistivity values



Drill Boat

Clam Bucket

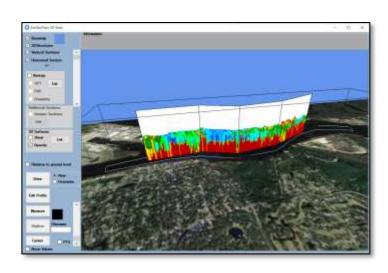
Dragline

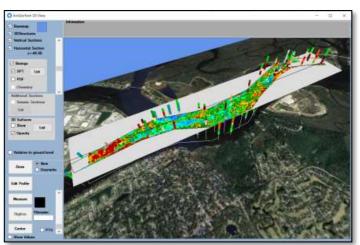
Cutter Suction

Backhoe

Trailing Suction

ArcGeoTwin Interactive Digital Ground Model

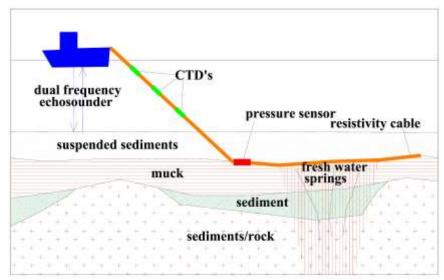





The ArcGeoTwin 4D Integrated Digital Ground Model provides:

- x,y,z and resistivity values of the entire subsurface to a depth of 40 ft.
 below the existing bottom
- Models referenced to local horizontal & vertical datum
- Geology, color coded by resistivity values
- Import project design
- Import bathymetric surveys both historical and current
- Import side-scan sonar imagery & sub-bottom survey profiles
- Import core borings (digital and original PDF)
- Compare core boring geotechnical data to Aquares geophysical data
- Import chemical analysis
- Import probes and bottom surface ponar grab samples
- Import jobsite photos & videos
- Compute material type quantity calculations
- View and export data in horizontal and vertical sections
- Choose excavating equipment types based on subsurface resistance values and material types
- Choose boring locations scientifically using geological structures
- Compare contract plan data to jobsite conditions

Benefits of an Aquares Geophysical Survey Prior to Core Boring Campaign





- Core borings identify subsurface material structures only at the boring hole location. Arc/Aquares surveys describe the entire subsurface permitting accurate quantity calculations.
- Core borings do not identify the extent of high horizontal and vertical geological variability. *Arc/Aquares surveys define the location, position and layering of each subsurface structure.*
- Core borings are expensive and require time consuming multiple site investigations numerous borings are required to describe the subsurface. Arc/Aquares 4D models describe the entire subsurface reducing the number of borings necessary. An Arc/Aquares geophysical survey is economical, often costing less that the mobilization of a core boring drill barge.
- Coring boring acquisition is costly and time consuming. Most Arc/Aquares surveys require one (1) week of data collection. Survey results are provide within two (2) weeks. Data are provided in 4D models on Arc's Jacksonville Florida server 24/7.
- Hydrographic surveys are performed under the direct supervision of a professionally registered hydrographer and PLS.
- Geophysical surveys are provided under the direct supervision of a professional geophysicist.





Arc Surveying & Mapping, Inc. (904) 384 8377

www.arcsurveyors.com

Contact: John F Sawyer <u>jsawyer@arcsurveyors.com</u>

Learn More about Jacksonville Harbor Deepening

https://www.jaxport.com/cargo/port-improvements/harbor-deepening/