

PORT CHAMPIONS:

EVOLVING NAVIGATION PARTNERSHIPS, VISIONS, AND CHARTERS

Doug Stamper, PE, USACE Norfolk District David White, Virginia Maritime Association Jeff Florin, PE, Port of Virginia

Virginia's Ports

- 2nd largest on East Coast in tonnage & 3rd in containers
- 5 state-operated & 37 privately operated deep water marine cargo terminals
- > Largest coal export port in the U.S.
- > Largest ship building & repair complex in the U.S.

2015 Vessel Activity

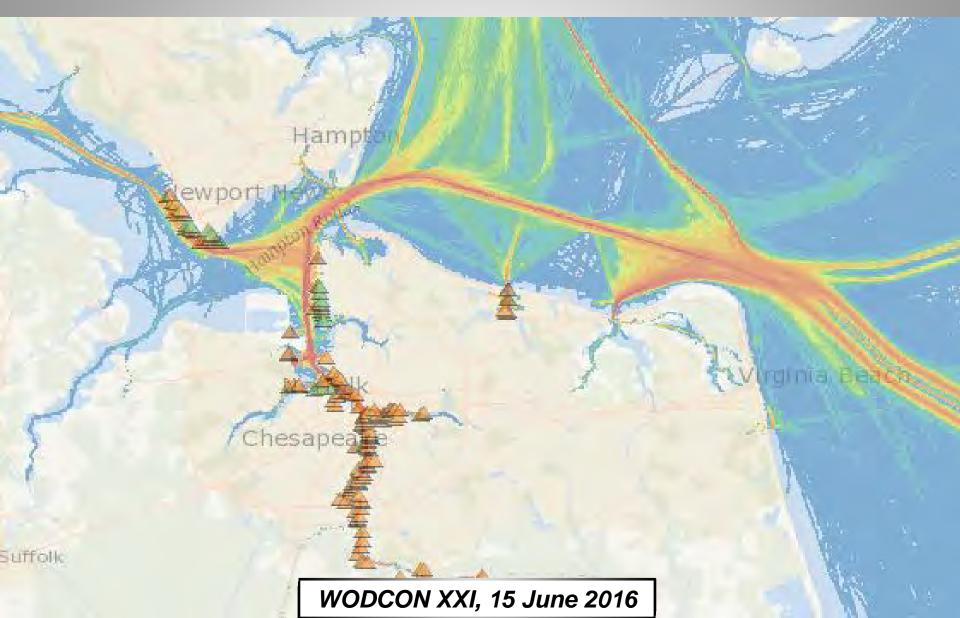
- > 5,334 Commercial Ship Arrivals & Departures
- > 3,585 Container Ships
- 723 Coal Ships
- > 1,026 Other Soy, Grains, Cars, Paper, Wood Chips,

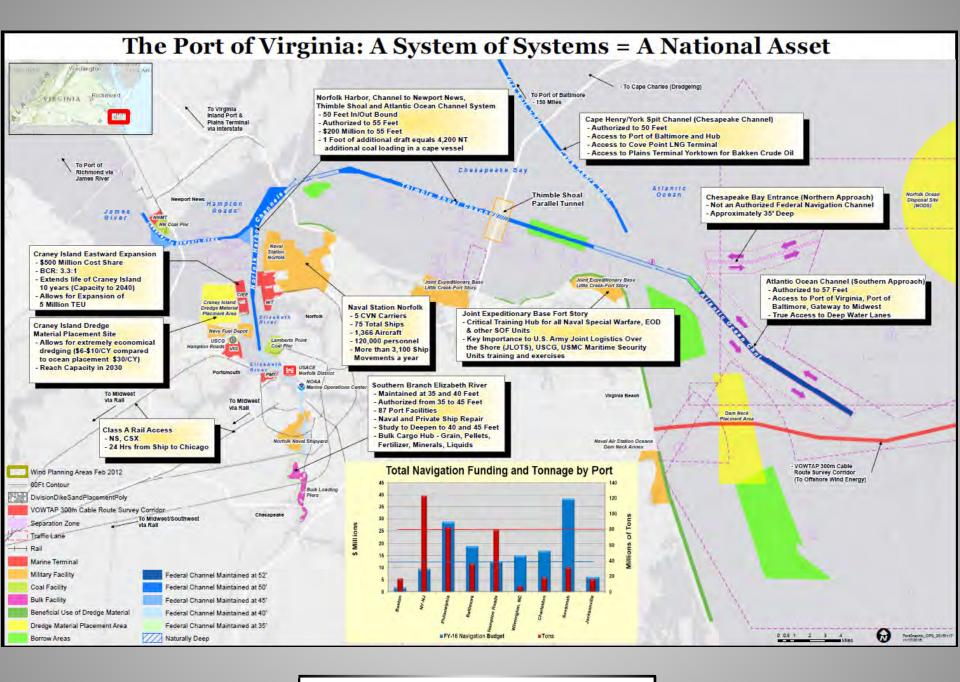
Petroleum, Scrap, etc.

> 6,800+ Barge Trips – Moving Grains & Oilseeds,

Aggregates, Coal, Petroleum Products, etc.

Virginia's Ports





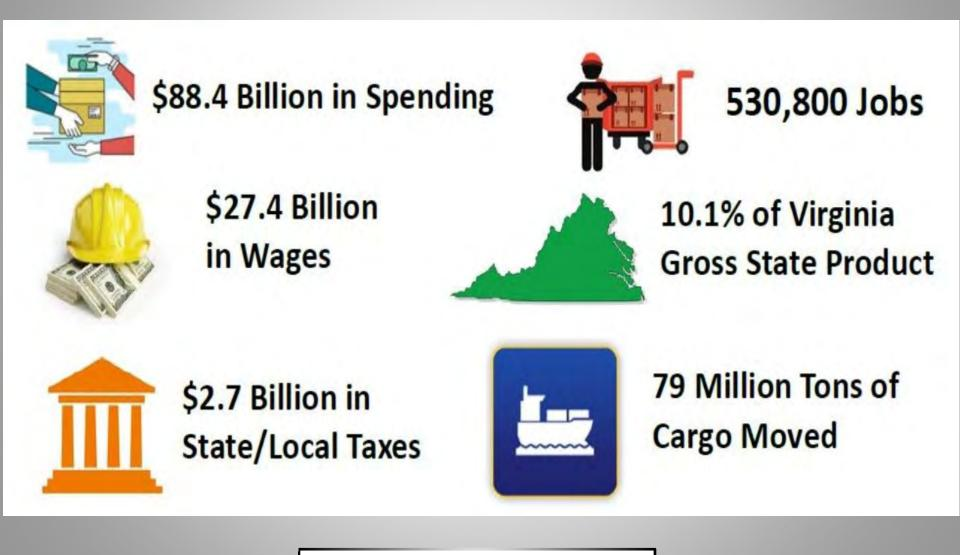
Port Industries

- Cargo Handling Equipment Sales / Repair / Services
- Cargo Owners (Importers/Exporters)
- Commercial Real Estate / Development
- Construction Services / Supplies
- Container & Chassis Sales / Services / Repair
- Customs Brokers & Freight Forwarders
- Dredging
- Education & Training
- Engineering Services
- Environmental Services
- Financial & Insurance Services
- Logistics Providers

Port Industries

- Longshore Labor
- > Pilotage
- Railroads
- Security & Emergency Services
- Ship Owners / Operators / Agents
- Ship Repair / Ship Building
- > Terminal Operations & Stevedoring
- Trucking
- > Tug & Barge Operators
- Vessel Equipment Sales / Repair / Services
- Vessel Supplies / Services
- > Warehousing & Distribution

Economic Contribution



2006 Hampton Roads Navigational Summit

The Mission Statement

"Unrestricted Navigation for the Port of Virginia."

The Vision Statement

"To meet the present and future needs of the Port of Virginia through the provision of a safe, secure, efficient, and environmentally compatible commercial and military navigation system and related land-based support facilities."

THE INAUGURAL HAMPTON ROADS NAVIGATIONAL SUMMIT Thursday, September 28, 2006

The Mission Statement Unrestricted Navigation for the Port of Hampton Roads

The Vision Statement Fo meet the present and future needs of the Port of Hampton Roads through the provision of a safe, secure, efficient, and environmentally compatible commercial and military navigation system and related land-based support facilities.

> We, the undersigned, do hereby support the collective efforts to meet the following navigational needs for the Port of Hampton Roads.

> > Navigational Needs

1. THE CRANEY ISLAND EASTERN EXPANSION

2. CONSTRUCT THE 45-FOOT & 40-FOOT PROJECT

3. SOUTH ATLANTIC CHANNEL

4. CONSTRUCT THE 55-FOOT PROJECT

DAVID HOST D

JOHN WALTERS

- Bill CoFER J. William Cofer

5. MAINTAIN NORFOLK HARBOR CHANNEL & CRANEY ISLAND

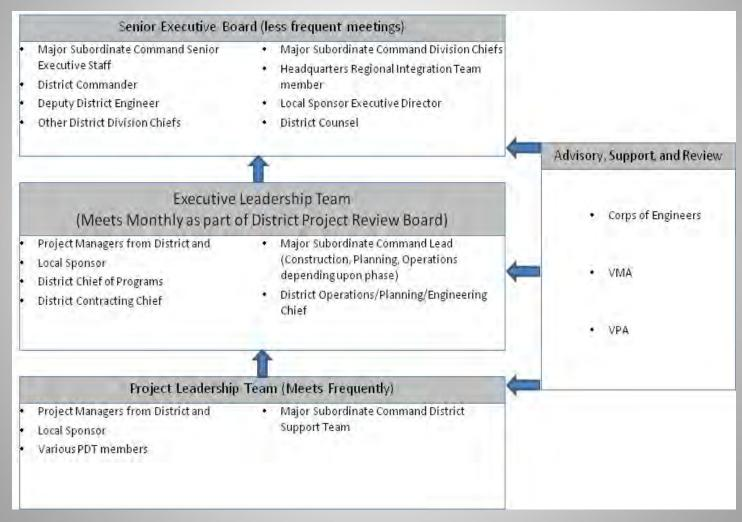
Valullaco 1 molue

m B. Wakh

a Quer heel Robert n. Fretlow Vaul loucheed Th Thomas Vous Stampel

T. T. Keeren Hert Star

Current Corporate Governance Model



Port Priority Projects

UNRESTRICTED NAVIGATION FOR THE PORT OF HAMPTON ROADS: "WIDER DEEPER SAFER"



Operations & Maintenance

Evolution of Container Ships

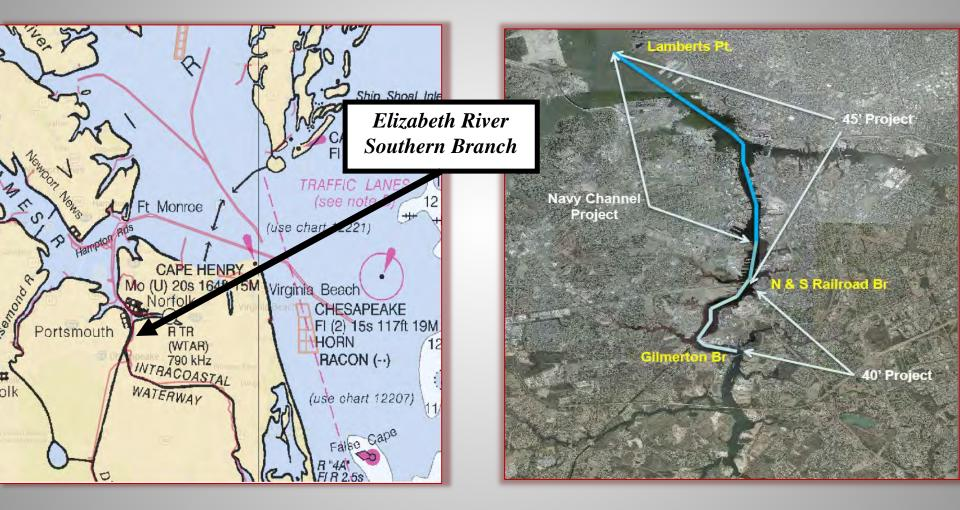




Craney Island Eastward Expansion



Deepening Elizabeth River and Southern Branch to 40' and 45'

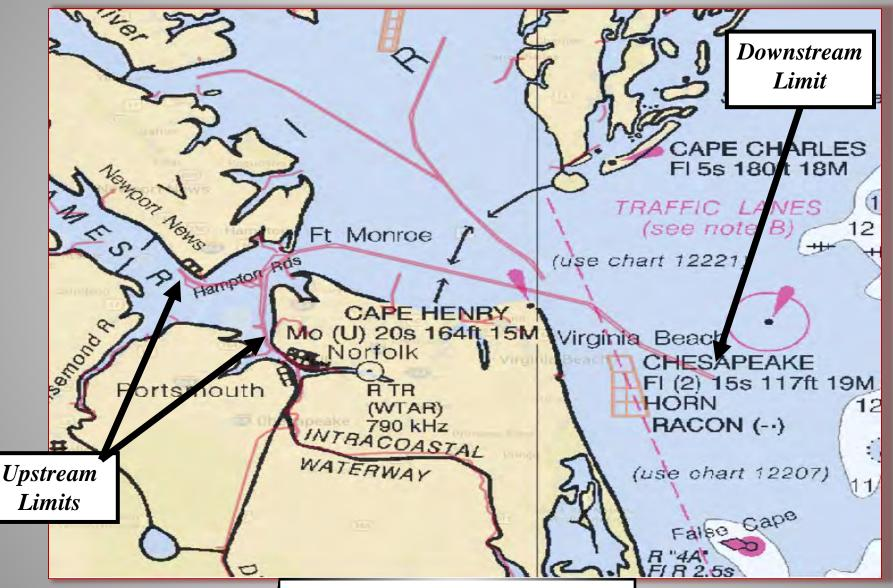


South Atlantic Channel area at the Entrance to the Chesapeake Bay



WODCON XXI, 15 June 2016

Construct the 55' Channel



LATEST RESULTS

- Outreach Efforts
 - ✓ Annual Meetings
 - Consistent Messaging
 - Stakeholder Participation
- SMART Planning
- General Investigation Studies
- Craney Island Expansion, Next Phase

Discussion

PORT CHAMPIONS:

EVOLVING NAVIGATION PARTNERSHIPS, VISIONS, AND CHARTERS

Doug Stamper, PE, USACE Norfolk District

David White, Virginia Maritime Association

Jeff Florin, PE, Port of Virginia

