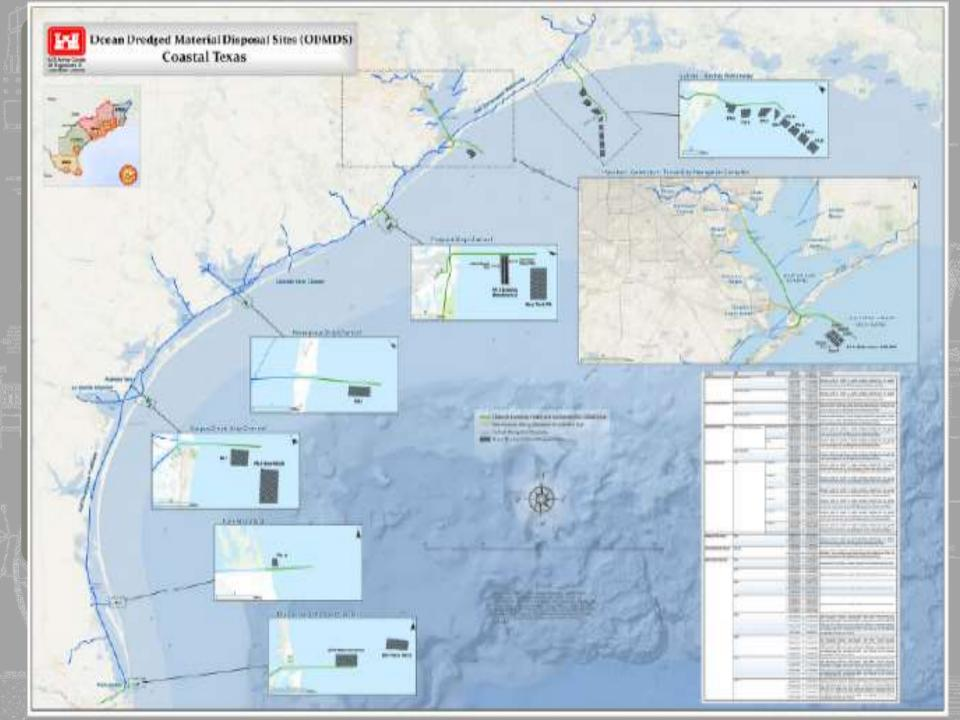
U.S. Army Corps of Engineers Operations Division

OCEAN DREDGED MATERIAL DISPOSAL SITES UPDATES

"The views, opinions and findings contained in this report are those of the authors(s) and should not be construed as an official Department of the Army position, policy or decision, unless so designated by other official documentation."







Federal Register change

- > Effective October 15, 2015
- > The previous wording within the 40 CFR 228.15 restricted the use of the ODMDS to only dredged material originating from specific federal channel reaches.
- Changed to include suitable dredged material from the greater vicinities of the respective federal channels.
- Provides flexibility for disposal facility management and 3rd party use






Sabine Neches Waterway

- Sabine Pass hotspot
- Increased sampling
- Flexibility with dredge plant











Galveston ODMDS Site Management & Monitoring Plan (SMMP)

- ▶ Jointly Developed by EPA and USACE
- ► Expands use of existing Galveston ODMDS to include dredged material from the Galveston Bay Complex
- ► Cost saving measure
 - · Reduce costs for bathymetry
 - Separate disposal zones de-conflict fed/non-fed work
- ► Specifies monitoring & management requirements
- Includes commitment to provide DQM and bathymetry data
- Post disposal summary report
- ► First time federal use in FY17 contract

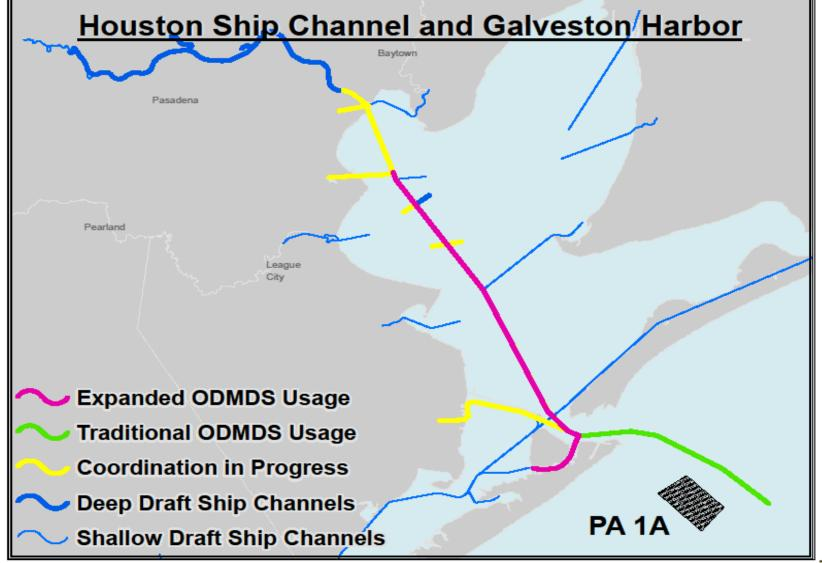














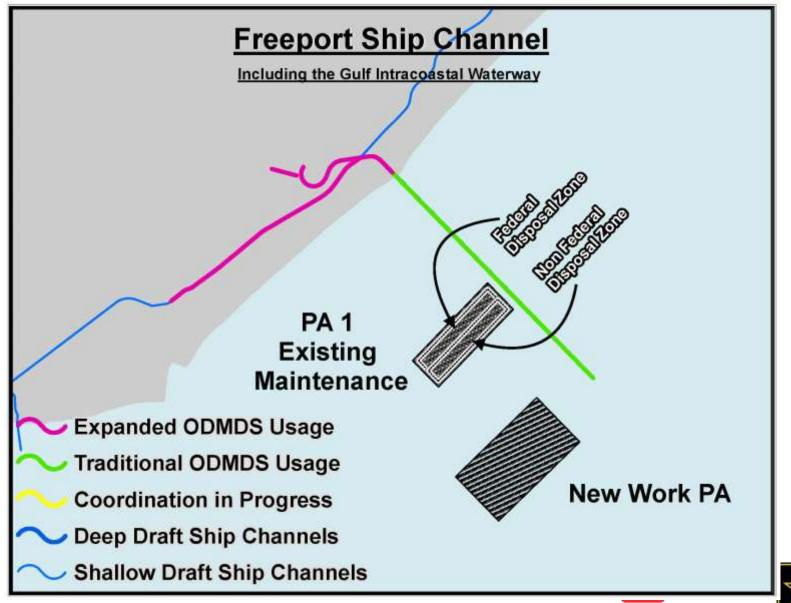


Freeport Harbor Channel

- Inside Channel material regularly placed offshore
- Longevity of upland confined sites in a critical capacity area
- Flexibility with dredge plant







FEDERAL AND NON-FEDERAL USE OF OFFSHORE DREDGED MATERIAL DISPOSAL SITES

Bailey's Brazoria Natt Wildlife Refuge GI Bastrop Maxi Island Richwood Вга 20 па STRATTON Lake Jackson RIDGE OIL FIELD Clute Dow Chemica! Company Jones Creek Houston San Bernard Natt Wildlife Service Layer Credits: Sources: Earl, HERE, DeLorme, Intermep, Increment P Corp., GEBCO, USGS, FAO, NPS, NRCAN, Geobase, IGN, Kadastar NL 1.25 2.5


GIWW: Brazos to Freeport





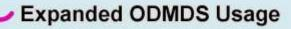
Matagorda Ship Channel

PA₁





05



Traditional ODMDS Usage

Coordination in Progress

Deep Draft Ship Channels

Shallow Draft Ship Channels



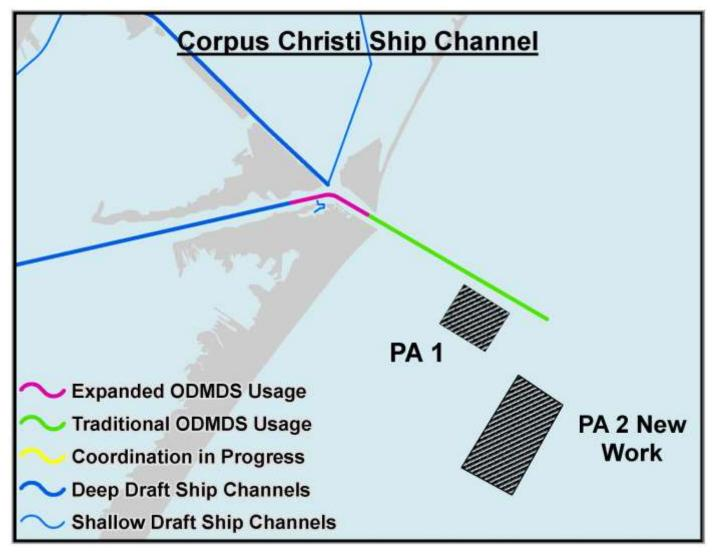


Corpus Christi Ship Channel

- Ferry landing hot spot
- Increased sampling
- Flexibility with dredge plant











Brazos Island Harbor (Brownsville)

- BIH Inside Channel Hotspots
- Increased testing
- Flexibility with dredge plant









